E: ISSN No. 2349-9443

Asian Resonance

Spatial Status of Infrastructural Facilities in Horticulture Sector of Jammu and Kashmir 2011-12

Abstract

Horticulture has emerged as an important and growing sub sector of agriculture., offering a wide range of choices to the farmers for crop diversification . It also provide ample opportunities for sustaining large number of agro industries which generate substantial employment opportunities. The state of J&K offers good scope for cultivation of horticulture crops, covering a Variety of temperate fruits, sub tropical fruits , floriculture, and vegetables . Apart from the geographical conditions required for the growth of the horticulture the growth of this sector is also attributed to the various infrastructural facilities . In the given paper an attempt has been made to identify the strength of various infrastructural facilities which contributes immensely for finding ways of increasing productivity and generating better livelihood options in the study region.

Keywords: Horticulture, Sustaining, Geographical, Attributes, Infrastructural, and Livelihood

Introduction

India with diverse soil and climate comprises of several agroecological regions which produces a variety of horticulture crops. These crops form a significant part of the total agricultural produce in the country. This horticulture sector contribute to 28.5% to the GDP of agriculture and 52% of export earning in agriculture. Horticulture is the allied activity of main agricultural system. The state of Jammu &Kashmir is geographically governed by such conditions which are suitable for the cultivation of variety of fruit crops. Its diverse physiography provides the conducive environment to support the fruit crops ranging from sub tropical to temperate type. Horticulture contributes significantly in the economy of the state. The state produces about 3.8 mMT of horticultural crops from an area of 0.30m.ha . The major horticulture production comprises fruits (58.73%)and vegetables(41.24%).In the present study an attempt has been made to understand the status of infrastructural facilities which equally contributes in the growth of this sector along with the natural factors.

Study Region

The Jammu and Kashmir is the northern- most state of India. The Jammu & Kashmir is situated between 32.17° and 36.58° north latitude and 37.26° and 80.30° east longitude. The total area of the State is 222,236 sq. kms. The state is 640 kms in length from north to south and 480 kms form east to west. The surrounding mountains, which are always snow-clad, rise from three to four thousand metres above sea level. It is located mostly in the Himalayan Mountains and shares a border with the states of Himachal Pradesh and Punjab to the south. Jammu and Kashmir consists of three regions: the Jammu, the Kashmir valley and the Ladakh region. Jammu and Kashmir's economy is predominantly dependent on agriculture and allied activities. Horticulture plays a vital role in the economic development of the state. This sector is the next biggest source of income in the state's economy. In an attempt to improve the infrastructure in the state such as Metteled roads, Jammu and Kashmir railway link, Horticulture area under plant available, Canals, Storage capacity etc. In India, the total districts in the Jammu and Kashmir state is 22 and it's names as-Jammu, Anantnag, Baramulla, Budgam, Pulwama, Kupwara, Kathua, Rajouri, Udhampur, Kulgam, Doda, Bandipora, Ganderbal, Shopian, Poonch, Reasi, Kishtwar, Ramban, Samba, Srinagar, Leh and Kargil.



Shashi Prabha Assistant Professor, Deptt. of Geography, University of Jammu, Jammu

E: ISSN No. 2349-9443

Objectives

The objectives of the study are:

- To investigate the status of horticulture over the 22 districts of the state.
- The study emphases on the spatial variations in infrastructural facilities required for the growth of horticulture in the study region.

Role of Horticulture

Horticulture plays a key role in the Feed the Future Initiative with investments that seek to:

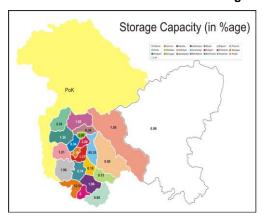
- Realize the opportunities of horticultural development
- 2. Improve food security
- Improve nutrition and human health
- Provide opportunities for diversification of income
- Advance economic and social conditions of the rural poor, particularly women

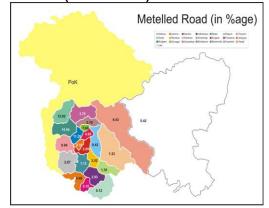
Asian Resonance

The present study is based on the secondary information wherein the statistical handbook 2011-12 was consulted. The relevant data pertaining to the selected indicators under study was recorded. As along with the natural factors the infrastructural factors also equally contribute significantly in growth of horticulture. The infrastructural factors such as storage capacity, godowns,irrigational facilities, area under horticulture, no.of plants available , no. of plants distributed, export of fresh fruits etc are taken into account. In order to understand the status of the selected variables under the study the suitable statistical and cartographical technique were applied. The recorded data were put further in percentages and suitable mapping has been done to reflect the spatial variations of infrastructural factors over the space in context of growth and development of fruit crops in the study region

Spatial Status of Infrastructure Facilities 2011-12									
Districts	Storge	No. of	Metteled		Area under	Plant	Plant	Export of	Export of
	Capacity	Godown	Road	(000Ha.)	Horticulture	Available	Distributed	Fresh fruits	Dry fruits
	(mmt)	(M.T)	(KMS)		(000Ha.)	(Lakhs)	(Lakhs)	(M.T)	(M.T)
Srinagar	0.03%	0.29	7.6	1.33	2.07	2.05	2	2.16	2.07
Ganderbal	0.38	1.77	2.7	3.83	2.95	2.95	2.89	3.08	2.95
Budgam	0.34	4.87	11.28	10.13	10.54	10.59	10.56	11.01	10.54
Anantnag	65.35	14.18	9.42	10.33	10.38	10.42	10.45	10.84	10.38
Kulgam	1.37	6.94	2.89	5.92	6.84	6.89	6.89	7.15	6.84
Pulwama	2.8	11.22	4.95	7.77	6.42	6.4	6.45	6.71	6.42
Shopian	2.1	7.53	4.1	4.93	8.62	8.62	8.67	9	8.62
Baramulla	1.36	6.05	15.54	10.65	10.16	10.18	10.23	10.61	10.16
Bandipora	1.68	2.65	3.79	3.77	2.17	2.13	2.11	2.27	2.17
Kupwara	2.34	5.16	12.02	7.73	9.25	9.27	9.34	9.67	9.25
Leh	0.98	1.18	5.42	0	0.5	0.49	0.44	0.52	0.5
Kargil	1.05	1.18	6.43	0	0.53	0.49	0.44	0.56	0.53
Jammu	12.54	17.72	0.49	18.72	2.21	2.21	2.22	2.31	2.21
Samba	0	0	0.18	2.32	0.98	0.98	0.88	1.02	0.98
Kathua	0.65	3.39	0.12	6.38	3.95	3.94	4	4.13	3.95
Udhampur	1.96	0.88	2.93	0.54	2.83	2.79	2.78	2.95	2.83
Reasi	0.14	1.77	1.13	1.08	2.02	1.97	2	2.11	2.02
Rajouri	1.96	5.31	2.87	1.05	3.78	3.77	3.78	3.95	3.78
Poonch	1.51	3.69	0.94	1.13	4.73	4.76	4.78	0.49	4.73
Doda	0.13	2.51	1.35	0.98	3.74	3.77	3.78	3.91	3.74
Kishtwar	0	0.29	1.23	1.02	2.44	2.46	2.44	2.55	2.44
Ramban	0.16	1.32	2.52	0.29	2.77	2.79	2.78	2.9	2.77

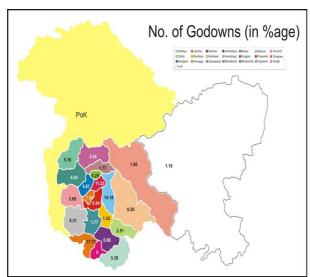
Source: Statistical Digest of Jammu & Kashmir (Yr: 2011-2012)

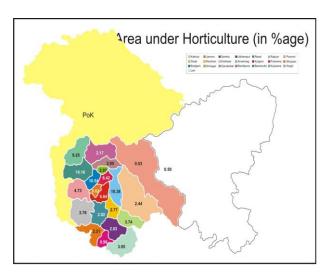


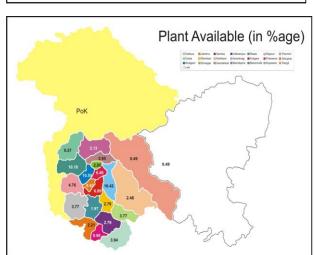


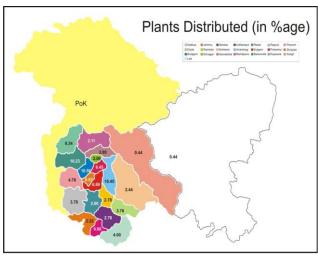
P: ISSN No. 0976-8602 E: ISSN No. 2349-9443

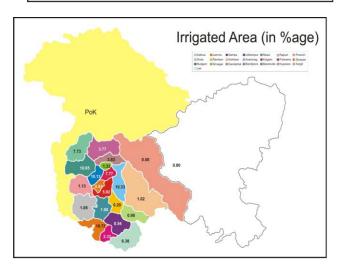
Asian Resonance

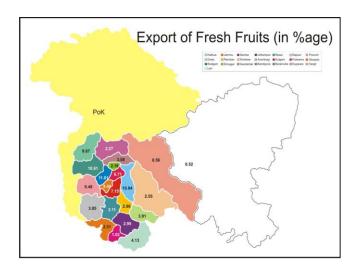




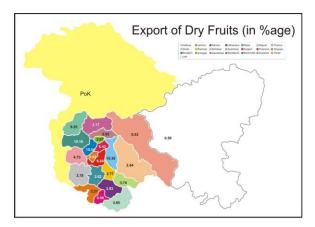








E: ISSN No. 2349-9443



Analysis and Suggestions

The adequate cold storage facilities are available for just 10% of Indian 's horticulture production . Out of the total annual production ,30-40 % is wasted before consumption. The similar kind of situation is prevailing in the study region the table reveals that the area under horticulture is maximum in Budgam district of the state. The district has recorded 10.54% of area under horticulture whereas, the district is lacking in infrastructural facilities of like storage and godowns in the district. In case of Anantnag district which stands next to Budgam district in context of area under horticulture has registered the highest percentage of storage capacity and satisfactory position in other infrastructural variables under study. Similarly, the Baramulla district has good proportion of area under horticulture but its status regarding the infrastructural facilities contributing in the growth of horticulture sector in the state is not found satisfactory. Further, the Leh and Kargil districts have very marginal share of area under the cultivation of fruit crops although the geographical conditions in this region are conducive for the cultivation of variety fruits .In case of the tropical and

Asian Resonance

subtropical belts of the study region which comprises the districts of Jammu, Samba, parts of Kathua, Udhampur, Rajouri and Reasi the share of area under horticulture is very low as the Samba district has recorded the lowest of 0.98% of area under the cultivation of fruits in the study region. Further, geographically the district of Doda and Kistwar are having the suitable conditions for the growth of all types of temperate fruits, but the table shows that the districts are lacking behind both in case of area under cultivation of fruits as well as the other infrastructural facilities in the area. These two district are neglected by the state government and can contribute in horticultural activities as the district from Kashmir region are of the similar geographical condition as of in case of Doda and Kistwar.It is expected that entry of international retail chains would improve the situation by augmenting the storage capacities, transportation, processing facilities and through efficient distribution ,thereby minimizing wastage and benefiting the farmers and the consumer through a more coordinated and systematic approach.

References

- Indian Institute of Horticulture Research, http://www.iihr.res.in
- Kumar, Sant, P.K. Joshi and Suresh Pal (2004). Impact of Vegetable Research in India. NCAP Workshop Proceedings No. 13. Published by National Centre for Agricultural Economics and Policy Research, ICAR, India.
- Marks, Cindy and Ralph Bean. (2005). People's Republic of China. Market Development Reports. Shanghai Region Fruit and Vegetable Markets. GAIN Report Number: CH5811. USDA Foreign Agricultural Service.
- Kumar, Praduman and Kumar, Promod (2003) "Demand, Supply and Trade Perspective of Vegetables and Fruits in India," Indian Journal of Agricultural Marketing, Vol17 (3): 121-130.